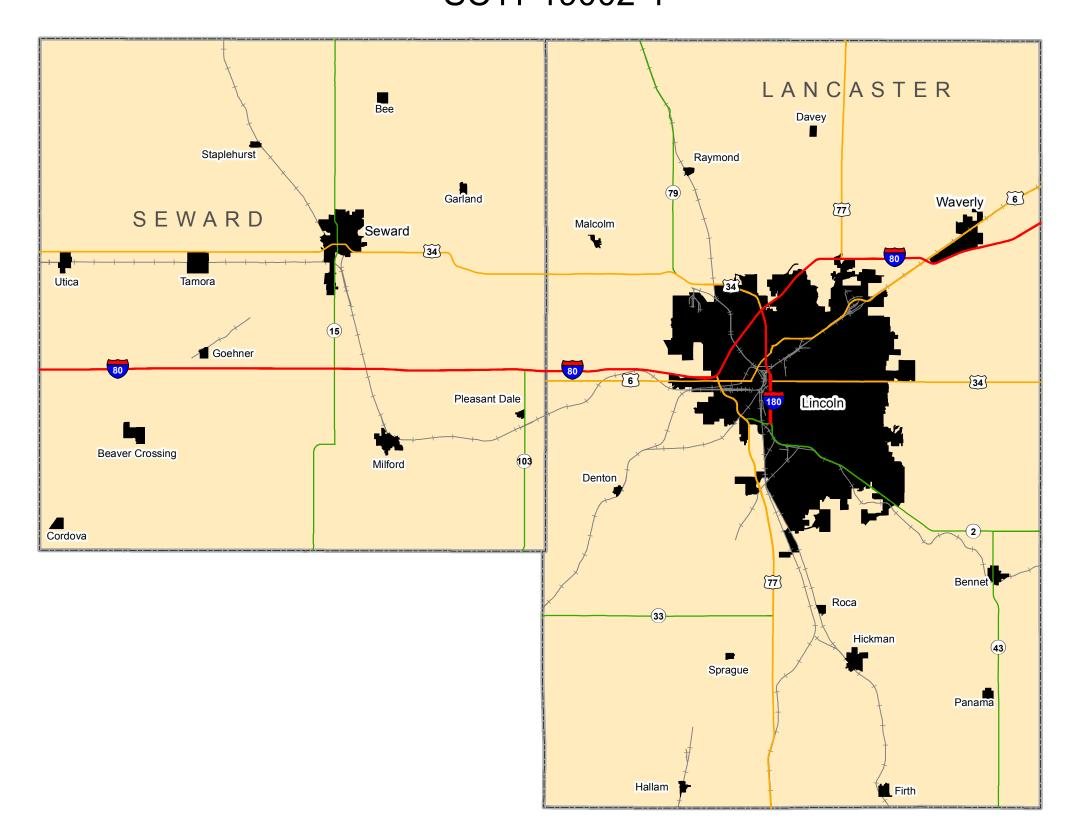
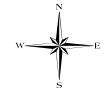
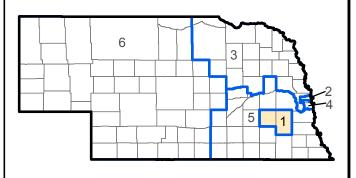
Supreme Court District 1 -LB 699 (2011) SC11-19002-1





Index Map



District 1 Statistics

White	Total Population 256,854	Percent Population 85.01%	Voting Age 203,604	Percent Voting Age 87.65%
Black	9,980	3.30%	6,758	2.91%
Hispanic	16,957	5.61%	10,423	4.49%
Native Amer.	2,193	0.73%	1,502	0.65%
Asian	10,033	3.32%	7,472	3.22%
Total Minority	45,303	14.99%	28,690	12.35%
TOTAL	302,157	100.00%	232,294	100.00%

Population Deviation = -2,233

Percent Deviation = -0.73%

Symbology

Interstates
U.S. Highways
State Highways

Roads

Railroads

Precinct Boundary
Supreme Court District

County Boundary

City or Village

Sup 3-19002 (Proposed Amendment, 5-15-2011) U.S. Bureau of the Census (Population Data), 2010

GIS

Geographic Information Systems

Map Created by: Trisha Schlake and Jack Dohrman Source: U.S. Census Bureau Date Created: 4-26-2011

