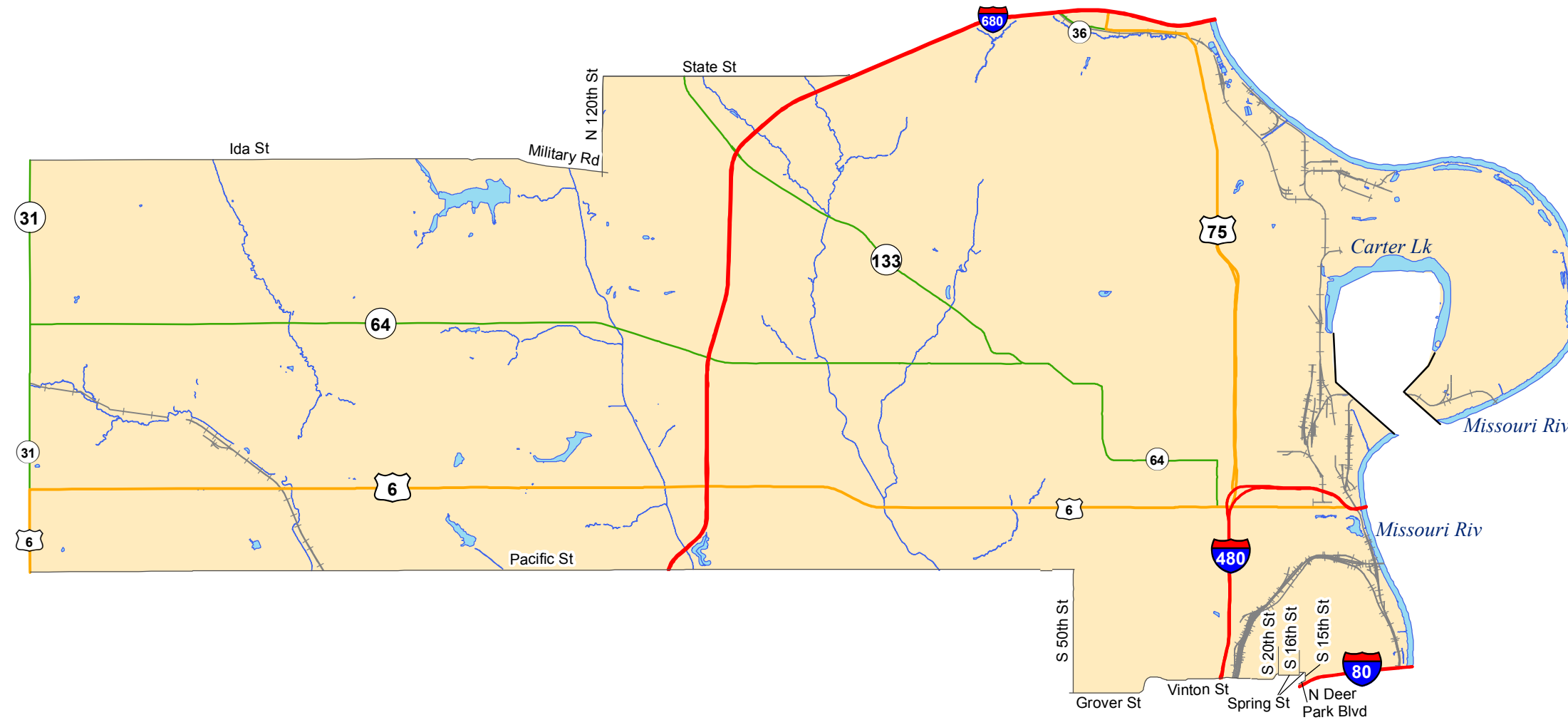
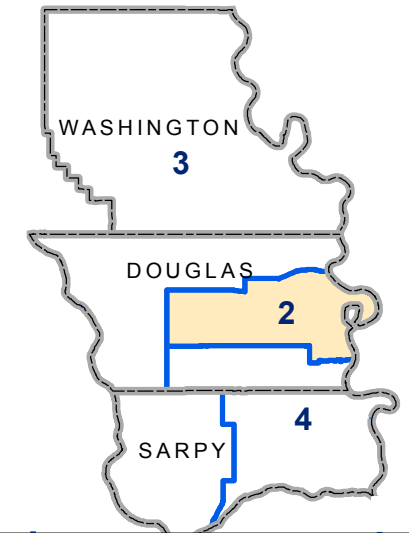


Supreme Court District 2 -LB 699 (2011)

SC11-19002-2



Index Map












District 2 Statistics

	Total Population	Percent Population	Voting Age	Percent Voting Age
White	206,846	67.15%	164,305	71.75%
Black	53,604	17.40%	36,341	15.87%
Hispanic	29,146	9.46%	17,265	7.54%
Native Amer.	2,415	0.78%	1,629	0.71%
Asian	9,117	2.96%	6,643	2.90%
Total Minority	101,174	32.85%	64,687	28.25%
TOTAL	308,020	100.00%	228,992	100.00%

Population Deviation = 3,630

Percent Deviation = 1.19%

Symbology

-  Interstates
-  U.S. Highways
-  State Highways
-  Roads
-  Railroads
-  Precinct Boundary
-  Supreme Court District
-  County Boundary
-  City or Village

Sup 3-19002 (Proposed Amendment, 5-15-2011)
U.S. Bureau of the Census (Population Data), 2010

GIS

Geographic Information Systems
Map Created by: Trisha Schlake and Jack Dohrman
Source: U.S. Census Bureau
Date Created: 5-16-2011

